A Guide to Geothermal Energy

John A. Paravantis January 2020

Origins of geothermal energy

Geothermal = mining of thermal energy



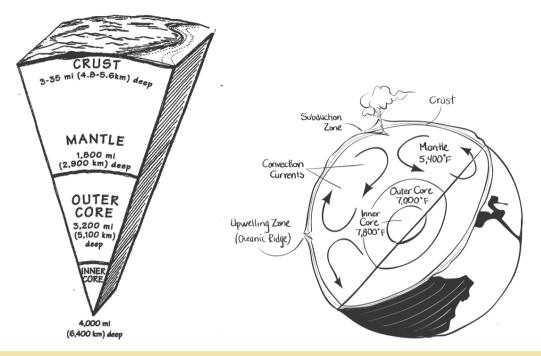
Kilauea Volcano, Hawaii. Volcanoes demonstrate that there is a great deal of thermal energy within the planet. (Hawaii Volcanoes National Park)

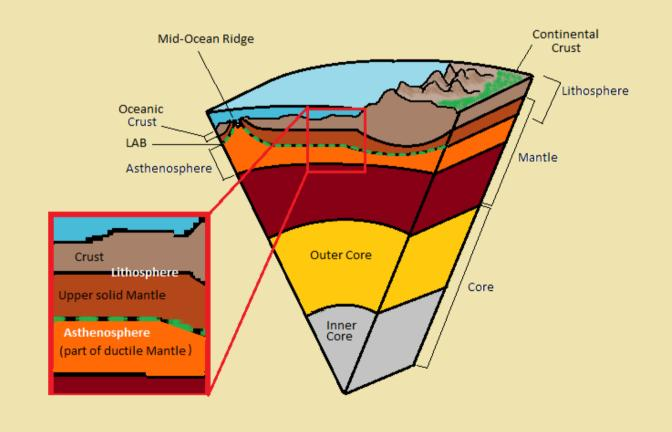
Geothermal heat is maintained by ongoing *radioactive* decay within the geosphere

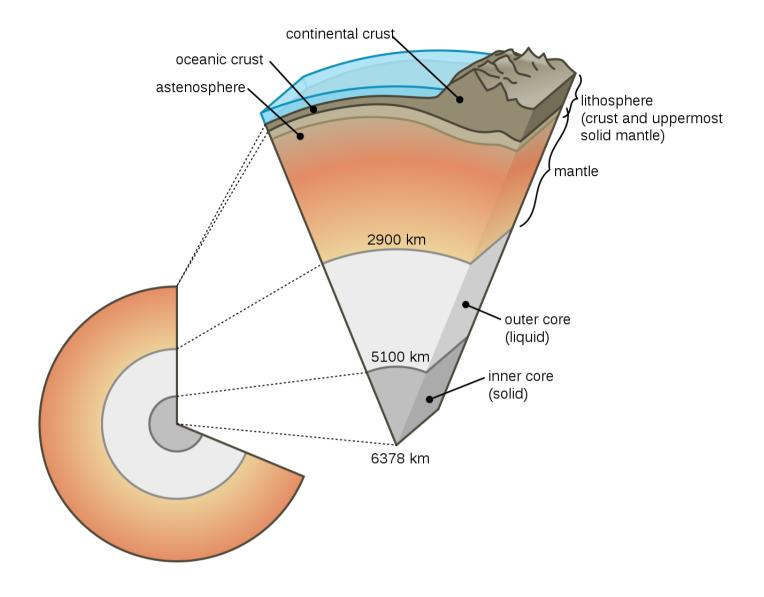
Table 1.2 Radioactive elements in common rocks in the Earth's crust.

Rock		Concentration		Heat generation, 10^-		⁶ cal/g ∙ yr
	U, ppm	Th, ppm	K, %	U	Th	K
Granite	4.7	20	3.4	3.4	4.0	0.9
Basalt	0.6	2.7	0.8	0.44	0.54	0.23
Peridotite	0.016	0.004	0.0012	0.012	0.001	0.0003

HOW DEEP ARE THE LAYERS OF THE EARTH?







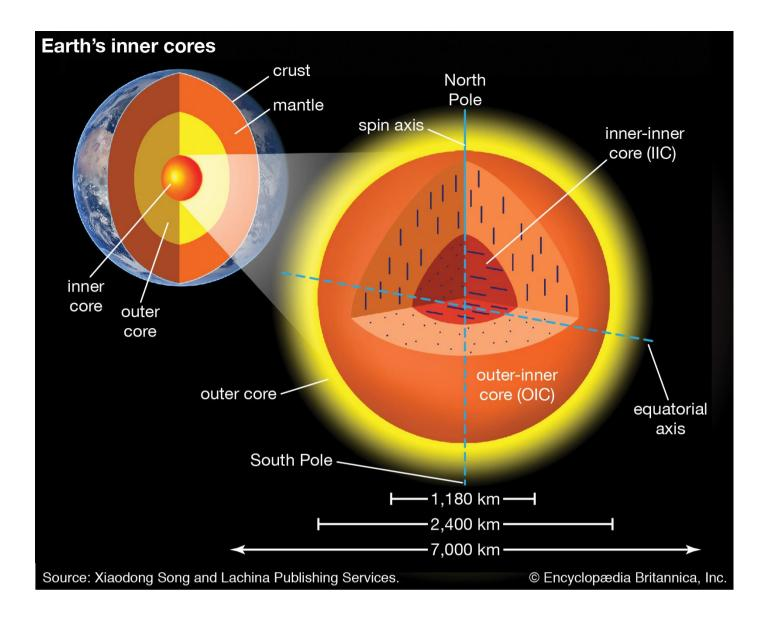
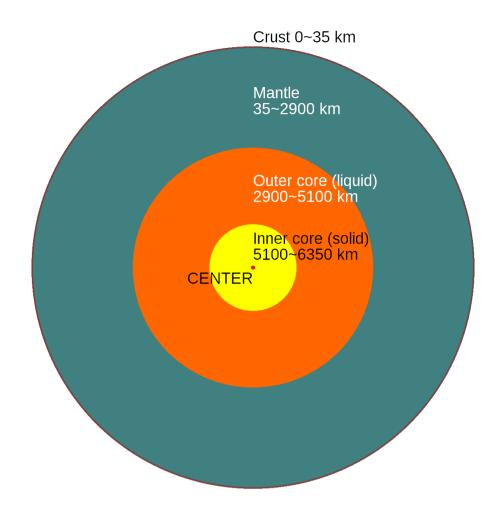
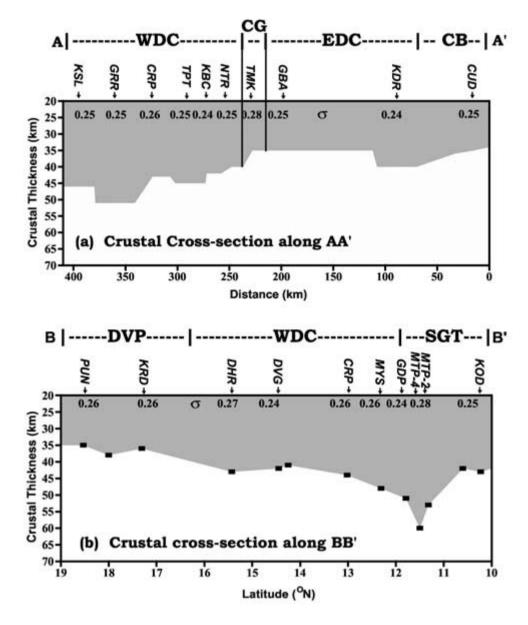


Table 1.1 Data on the Earth and its atmosphere from various sources; distances are not shown to scale.


Region	Distance from surface km	Temperature °C	g/cm ³
	— 300 ——	— 1125 ——	- 3.6 x 10 ⁻¹⁴
Thermosphere			
		— - 95 —	– 2 x 10 ⁻⁸
Mesosphere			6
		0	- 1 x 10 ⁻⁰
Stratosphere			2 40-4
Troposphere Crust	- 12	- 60	_ 3 x 10 ./2.7 continental
Crust	0 —	10	<al> <2.7 continental 3.0 oceanic </al>
01401		— 1100 ——	₹ 3.3
Manda			
Mantle	— 2900 ——	3700	/ 5.7
		4500	10.2
Liquid (iron) core			
	— 5100 ——	4300	- 11.5
0 . I' I '	0100	6000	
Solid inner (iron) core		4500	
——— (center) ————			- 11.5
	EARTH		Mesosphere 50~85 km
Troposphere 0~12 km		Strato 12~50	osphere 0 km



«Global observations show that the crustal thickness varies through the tectonic regions. While the continental crust is 30–70 km thick, the oceanic crustal thickness is 6–12 km. The oceanic crust is also denser (2.8–3.0 g/cm³) than the continental crust (2.6–2.7 g/cm³)» (https://www.sciencedirect.com/science/article/pii/B9780128136850000091)




For every 100 m, the temperature of the rock increases by about 3°C



JOURNEY TO THE CENTRE OF THE EARTH: Jules Verne - FULL AudioBook (<u>https://youtu.be/fNGMcJleEpM</u>)

Hot rocks heat water, which is trapped below impenetrable rock formation and forms geothermal <u>reservoirs</u>



A geothermal reservoir is a large underground area of hot permeable rock saturated with hot water and steam.

Temperature of geothermal reservoirs can reach 300°C

When this hot water comes up to the surface of the earth through cracks, it forms <u>geysers</u> or <u>hot</u> <u>springs</u>, which can be put to direct heating use

Pools, buildings, greenhouses

Old Faithful Up Close! (https://youtu.be/tShhZvvIM84)

Unbelievable Footage of the World's Most Famous Geyser (https://youtu.be/dldtGjOMlwl)

Characteristics of geothermal energy

Geothermal energy is a global resource



Geothermal has a surprising historical component

Prehistory, archaeology, anthropology, geology

For <u>over 1,000 years</u>, human populations have utilized geothermal energy directly (i.e. in nonelectric applications)

Beginning in the <u>20th century</u>, near-surface geothermal emerged as an important renewable energy resource for electricity generation

Utilization of geothermal

Technological research and development

Economic and political trends

Geothermal

Naturally occurring hydrothermal

Enhanced Geothermal Systems (EGS)

Issues in energy transformation and power generation

Technical, nontechnical, scientific, political

Residents of communities weighting the alternatives

Relying on nonrenewable power

Development of geothermal energy

Six continents of Earth




Geologic features

Mountains, geysers, fertile farmland, volcanoes, valleys

Determine if a site is likely to have geothermal energy

Prehistory

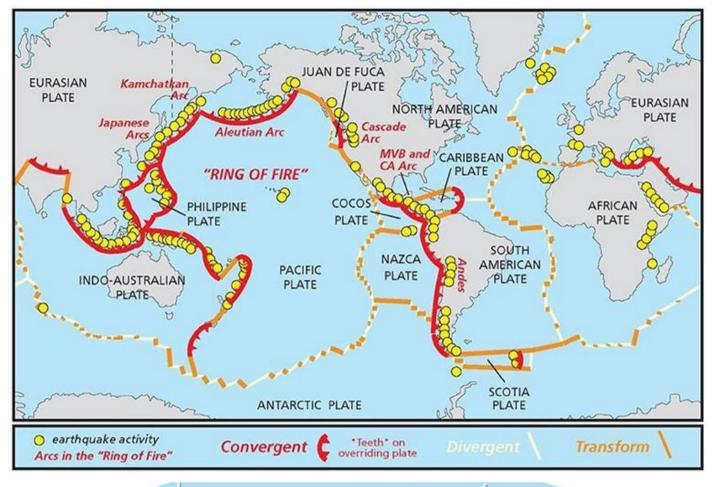
From <u>10,000 BC</u>

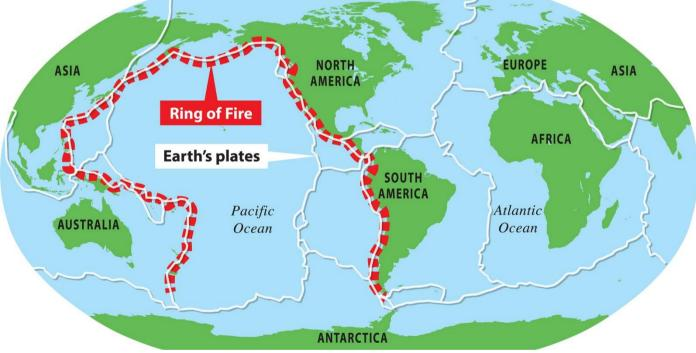


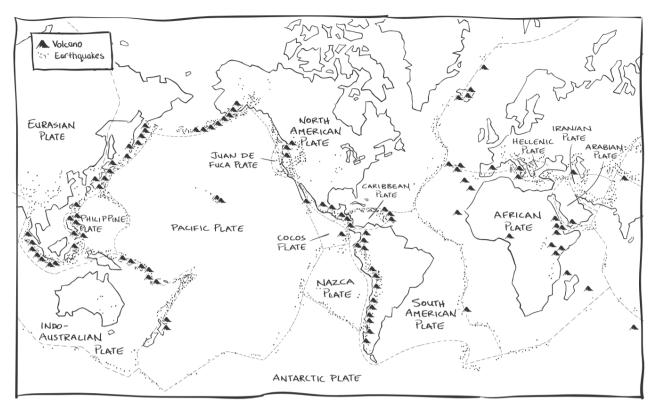
Official Trailer: 10,000 BC (2008) (<u>https://youtu.be/J73aDZuAx2I</u>) Events related to geothermal

Earthquakes, volcanic eruptions, hot springs Geothermal reservoirs, plate boundaries, convection currents Cartography

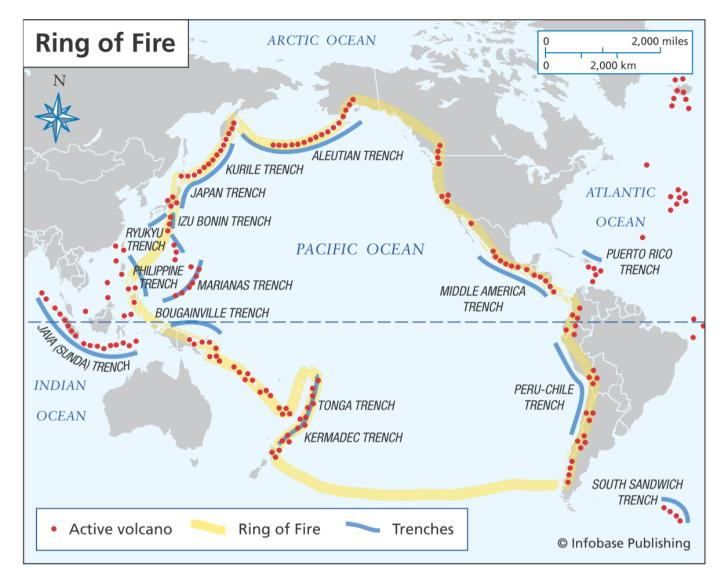
Ring of Fire







This map shows the edges of the tectonic plates that form the Pacific "Ring of Fire." The edges of the continents that surround the Ring of Fire are prone to earthquakes and volcanoes and have some of the best geothermal resources in the world. This includes the western part of North, Central and South America; New Zealand; Indonesia; the Philippines; Japan; and Kamchatka (eastern Russia). Some of the other prime geothermal locations include Iceland, Italy, the Rift Valley of Africa, and Hawaii.



Ring of Fire. Most of the major producers of geothermal energy are located along the Ring of Fire.



Krafla Geothermal Station in northeast Iceland. Despite having the richest geothermal resources in the world, in Iceland most electricity is generated with hydroelectric power. (*Mike Schiraldi*)

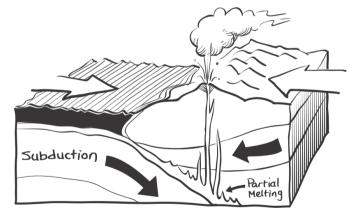
Archaeological digs are very expensive

Africa, Middle East, Asia

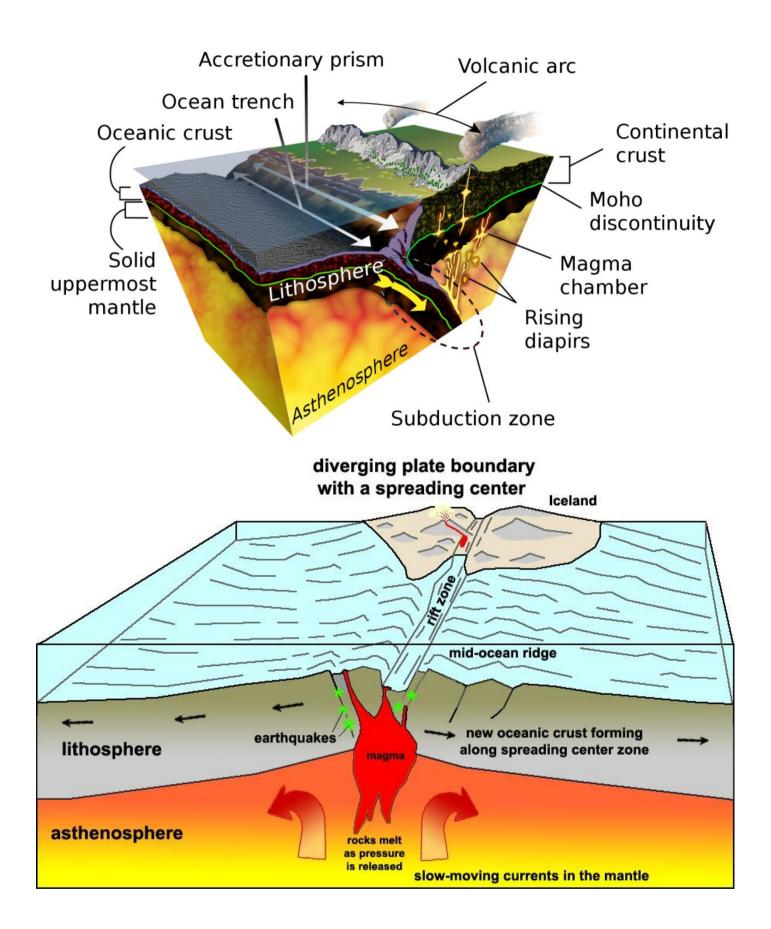
Did <u>prehistoric</u> people use geothermal energy?

Important terms for geothermal locations on the globe

Ring of Fire, plate tectonics, subduction, spreading centers, hot spots



Magma can reach the earth's surface, or near the surface, where the crust is "fractured" or thinned, such as at plate boundaries.



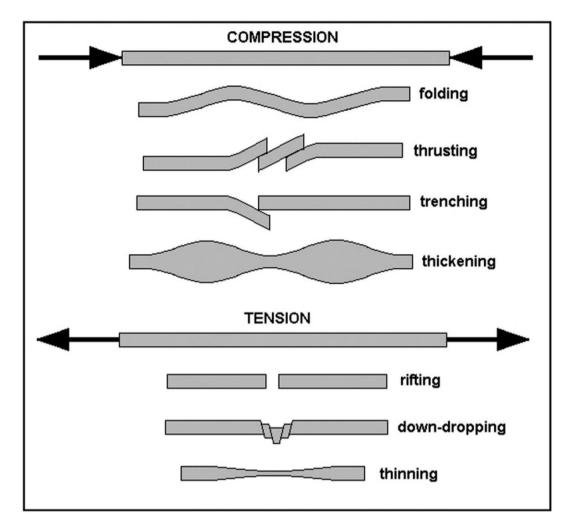


Fig. 1.1 *Response of plates to compression and tension.*

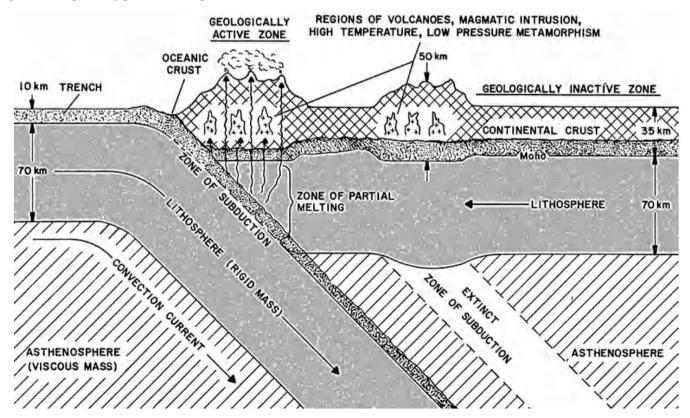


Fig. 1.3 Schematic model of a trench or subduction zone; after [20].

Surface features important in geothermal

Volcanoes, geysers, mineral deposits, hot springs, fumaroles





Prehistoric artifacts or fossils

Might be related to use of geothermal energy

Big concepts in history

Time, chronology, causality, change, conflict, complexity

Representations of Earth

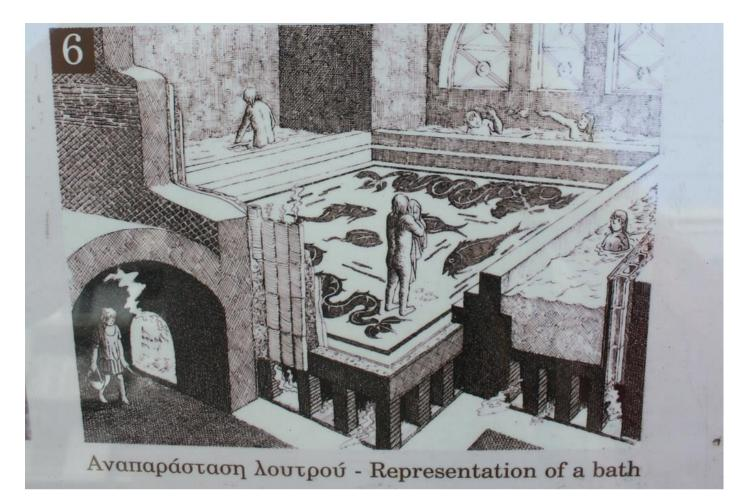
Maps, globes, photos

Chronological thinking

Past, present, future

Roman society

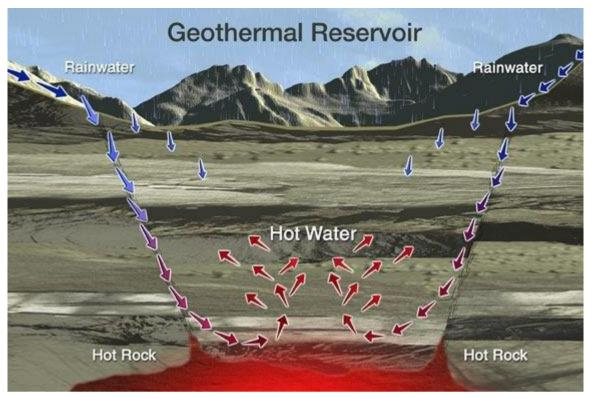
Political and social importance of Roman <u>bathhouses</u>



Using geothermal energy to heat a bathhouse

Designing deluxe heated floors Ancient civilization's use of geothermal energy before the Romans Roman use of geothermal energy Using scientific methods to determine the location of bathhouses Historically, were all people immediately accepting new technologies? Societal attitudes towards renewable energy, <u>geothermal</u> energy, and <u>biofuels</u> Historical evolution of how people used geothermal energy Bringing geothermal energy to widespread use Industrial revolution (James Watt, Tomas Edison)

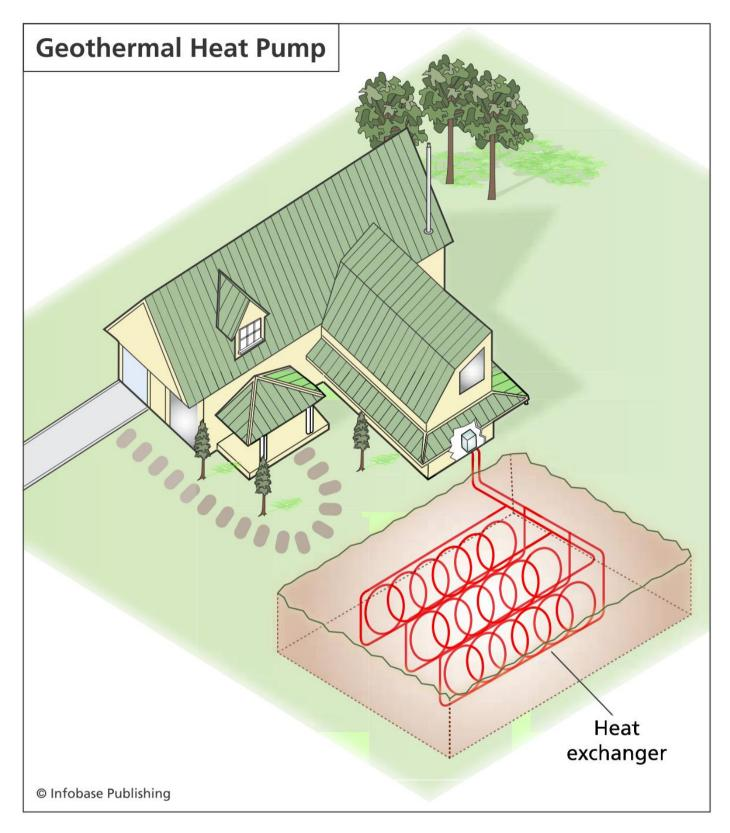
Geothermal reservoirs



Heat is abundant in the earth, but it varies by location

Geothermal <u>heat pump</u> systems

Geothermal energy may be captured (just a few meters underground or underwater) Heat and cool buildings directly (without the need for storage)



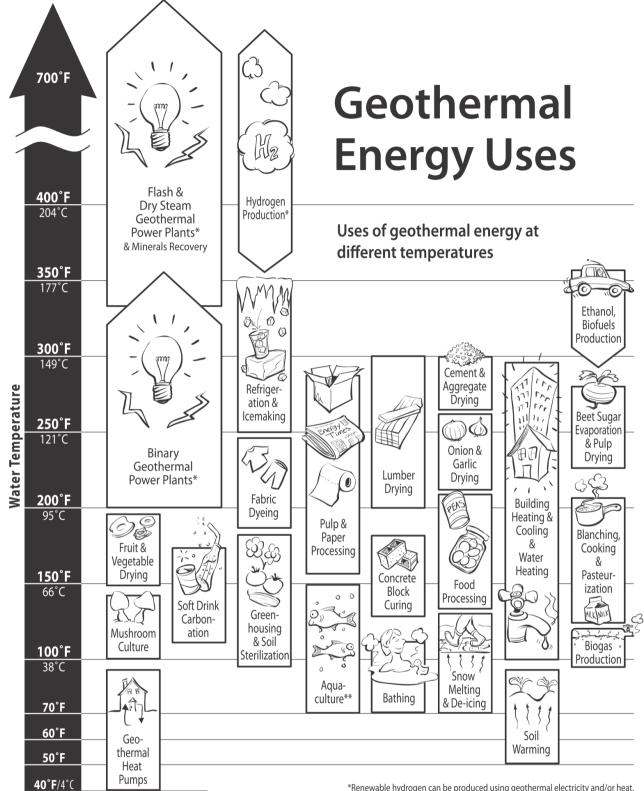
A geothermal heat pump system is a very energy-efficient way to heat and cool. (Source: EERE)

Patterns of concentrated features where the temperature of the Earth is higher

Tectonic plate boundaries of subduction zones and spreading centers

<u>Hot spots</u>, e.g. Hawaii, Iceland, Yellowstone; crustal expansion in the western US, between the Pacific and North American plates

Uses of geothermal energy



©Geothermal Education Office 2005 • www.geothermal.marin.org Illustration & Design: Will Suckow Illustration, www.willsuckow.com *Renewable hydrogen can be produced using geothermal electricity and/or heat. **Cool water is added as needed to make the temperature just right for the fish.

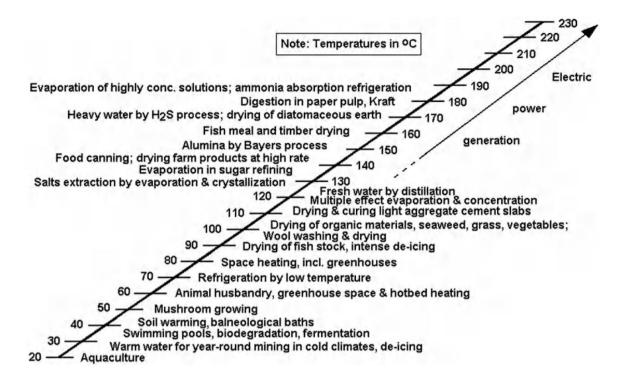


Fig. I.1 Modified Lindal diagram showing applications for geothermal fluids.

Geothermal drilling




Fig. 3.1 Discharge from a well at the Ahuachapán field, El Salvador [1] [WWW].



Fig. 3.2 Initial blowing of an Indonesian well at the Dieng geothermal field [1] [WWW].

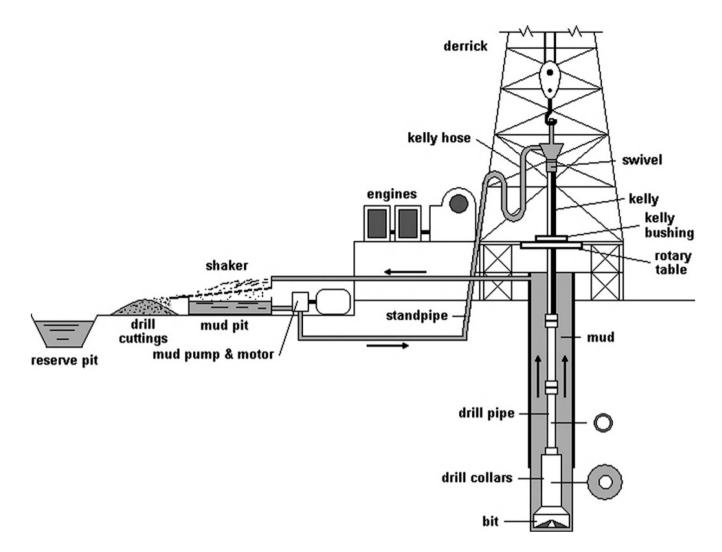


Fig. 3.4 Typical drill rig setup; not to scale.





Fig. 3.5 A tri-cone roller bit designed for hard rock formations, manufactured by Hughes Christensen [4].

Geothermal well blow out in Azufres, Mexico (<u>https://youtu.be/D-FIXDsieeY</u>)



A geothermal system consists of the power plant, the thermal reservoir, and wells to connect the two.

ORCHYD project (Horizon 2020)

ORCHYD

«Novel Drilling Technology Combining Hydro-Jet and Percussion for ROP Improvement In Deep Geothermal Drilling»

ROP = Rate of Penetration

Deep geothermal energy

Key development gateway for geothermal energy

Heat energy recovery

Geothermal electricity production

Enhanced Geothermal System (EGS)


Combines electricity and heat (thermal energy) production

European Renewable Energy Council

Rethinking 2050 program

Both electricity and thermal energy production are expected to multiply

https://www.buildup.eu/en/practices/publications/re-thinking-2050-100-renewableenergy-vision-european-union



Geothermal energy

Carbon neutral

Widely available

Can provide stable supply (unlike wind and solar)

Unfilled potential

Currently geothermal supplies <2% of global energy

Viable geothermal reservoirs

Deep saline aquifers

Hot dry rocks

In both reservoirs

Heat is transported to the surface via boreholes/wells

Colder water is injected into the reservoir

This water is heated before it is returned to the surface

Reservoir permeability may be artificially stimulated to increase the fluid flow rate

Natural fracture permeability is boosted

Targeted multilateral drilling may connect to a well

Key barriers to widespread adoption of geothermal energy

(1) Very low <u>efficiency</u> with which heat at depth is recovered to the surface

EGS demonstration projects have typically recovered 0.2~2% of available energy

(2) Lack of versatility and viability of available drilling methods

Exploit multilateral and directional drilling strategies

Intersect fracture permeability

Maximize sweep efficiency (i.e. contact between cold injection fluids and hot rocks)

(3) The showstopper remains the slow <u>rates</u> of conventional drilling to the greater depths of sufficiently hot rocks

>4 km through hard rocks

ORCHYD aims to

Develop and demonstrate a new generation of hybrid Hydro-Percussive drilling technology Extend drilling performance in very hard rock

From the actual range of 1-2 m/h to a range of 4-10 m/h

Design and produce a new Hydro-Mechanical Dynamic rock cutting process

Well adapted for drilling deep hard rocks

Very hard, mainly crystalline, deep rocks

Redesigning and merging two mature technologies

(1) High Pressure Water-Jetting (HPWJ)

(2) Percussive Drilling

Reduce

Cost of deep geothermal drilling

Risk of investment in high-enthalpy geothermal projects (producing electricity and heat) Improve competitiveness of a carbon-free renewable resource

Factor affecting the performance of deep drilling operations

Difficulty of breaking deep rock formations with acceptable drilling speed (ROP)

Low efficiency of drilling into deep hard rocks

Strong geostatic stresses

Weight of overlying rock mass

«Overburden pressures»

Tectonic deformation history

Hydrostatic pressure

Weight of drilling mud column inside the well being drilled

Abrasiveness and natural heterogeneity of rock matrix

These strengthening effects

Cause intense compression keeping rock particles

Pressed against each other

Resistant to brittle fracture

Increase the time required to carry out the last deep drilling sections considerably And therefore the associated costs

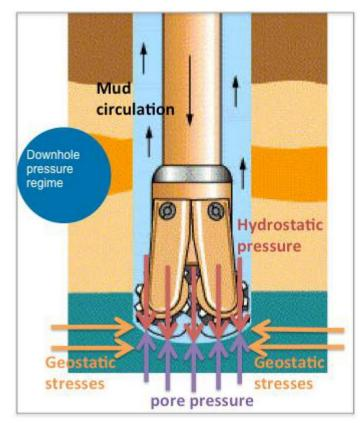


Figure 3: simplified representation of downhole pressures regime

Releasing the bottom of the borehole from high level of confining stresses

Significantly weakens the rock in-situ

Before it is attacked by the advancing mechanical drilling bit

Increases ROP considerably in deep drilling operations

ORCHYD proposes to induce the process of stress release using

High Pressure Water Jet (HPWJ)

Up to 200 MPa pressure

 $1 Pa = 1 N/m^2$ (N=Newton)

200 MPa = 1973.8 Atm (<u>https://www.asknumbers.com/atm-to-megapascal.aspx</u>)

Cut grooves with most effective geometry to modify the stress field favorably

Optimal geometry is poorly understood for fluid-immersed hard rock under high confinement

Determine optimal jetting process to cut such grooves

Adopt optimal geometry of drilled bottom-hole

By designing the best drilling bit profile

Adopt a new percussive dynamic bit-rock cutting process

Existing air hammers cannot be used at great depths

Propose new hydraulic percussive hammer technology using drilling mud fluid

This technology is mastered and about to be marketed

CRILLSTAR

A couple of videos on DrillStar (partner to ORCHYD)

Drillstar Industrial know how (https://youtu.be/IwMrRCbYIgA)

Prix de la vocation féminine 2016 Marjolaine Destandau de Drillstar Industries (<u>https://youtu.be/LAvVRSobuPM</u>)

ORCHYD and DrillStar

Sensors in the laboratory cannot observe the progressive breakup of different rock types for representative rock drilling conditions

There has remained a poor understanding of the actual processes driving the fracture and comminution of the rock microstructure

At the jet-weakened bit-rock-mud interaction zone down the hole

Virtual experiments will be carried out

Advanced numerical modeling technology

The following four processes will be addressed in ORCHYD

(1) Stress release in deep boreholes

(2) HPWJ of slots

(3) Percussive drilling under downhole pressure conditions

(4) Combining (1), (2) and (3) at scale to represent drill penetration performance in an integrated hydro-mechanical dynamic drilling process

ORCHYD will develop, test (in pilot drilling with full scale bit), and deliver prototypes of the new integrated drilling system

HPWJ up to 200 MPa

In-situ stress regimes corresponding to drilling depths up to 5000 m

The HPWJ will exploit the axial vibrations of the drillstring as activation energy

Will be adapted to the new drilling system using a percussive hammer

This technology has the advantage of damping detrimental vibrations in deep hard rock

The University of Piraeus research team

Environmental and social acceptability

Geothermal energy and public policy

Proposed geothermal power plants

<u>Complex</u> requirements

Political issues

Various <u>stakeholder</u> groups have interest or concern about the future of geothermal energy development

E.g. business owners of hot springs

Judgment on science and technology is involved

Environmental impacts are a central issue

NIMBY and PIMBY issues

Environmental impacts of geothermal leases

Impact to groundwater drilling ~ short-term

Test wells may go 2,000 to 3,000 feet (600 to 900 m) deep

Noise ~ short-term and intermittent

Loss of vegetation, habitat, and soil \sim long-term

Visual impacts ~ long-term

Disruption of natural beauty

Increase in residential development

Provision of long-term jobs

Town Council meetings

Position papers

Support (or not) of use of public lands

Leasing subsurface land to private industry



The Rock Station Town Council has been considering geothermal energy use for the last two decades but because of strong local opposition, approval of a geothermal power plant has repeatedly been put on hold. Opposition includes local hot springs resort owners and a vocal homeowner's group.

Now, however, new technologies as well as strong support from the Colorado State Governor's office and the U.S. Department of Energy make the construction and location of this power plant more appealing.

Your responsibility will be to listen to all sides of this proposal and to either approve or disapprove of a Memorandum of Agreement with the Colorado State Governor's office. This memorandum is the last hurdle that developers need before building the geothermal power plant in Rock Station.

If you reject the plant proposal, you must use the Position Paper handout to provide the voting public with a position thesis and specific supporting evidence.

If you approve the plant proposal, you must figure out how to mitigate (lessen the impact of) the concerns of homeowners and resort owners.

Requirements

- 1. Instead of researching and producing a PowerPoint, each of your group's members must complete the accompanying "Pro and Con" handout with research.
- 2. Additionally, each member of the council must come up with five questions to ask the presenters during the Town Council meeting.
- 3. Make a decision; not all council members need to agree. A simple majority is necessary for approval or rejection.

Sources

DiPippo, R. (2012). Geothermal power plants: Principles, applications, case studies and environmental impact. Elsevier.

Tabak, J. (2009). *Solar and geothermal energy*. Energy and the Environment, Facts on File, An Imprint of Infobase Publishing.

US Department of Energy (n,d.). *Geothermal energy: A geothermal teacher guide for grades 9-12*. Geothermal education office, Tiburon, California.